

What is 20 Warner Park Ave, Laingholm Worth to You?

Our Property Owner:

The Owners are genuinely motivated to sell their property and move on to the next stage in their property journey. Your feedback in what YOU would pay for their property is valuable as it will help them to determine what their property is worth. A property is worth what someone will pay for it.

Determining Value:

Deciding what you would pay to make this home yours is largely subjective and doesn't lead to a right or wrong answer. It is determined by a number of factors and will change for each person viewing it. Things such as finance, first impressions, value for money, personal circumstances, other properties you have seen, lost out on or made offers on will all help you to determine the price you would be willing to pay to own this home.

YOUR HOMEWORK - HOW TO USE THIS GUIDE:

We have selected the following properties because they have characteristics that match the property being sold (please note the date of the sale). This could be location, style, floor area, number of bedrooms, views, age, land size. We would expect this property to be somewhere within the vicinity of the sales range these properties offer. Look at each of the photos and google the properties we have suggested and compare them with the property we are selling. This will help you decide whether **YOU SEE** value below, above or at that level. The market will always dictate the final price, but we trust this document helps you to work out whether your budget will fit?

We are very happy to keep in touch with you once a property has sold with the sale price or to chat to you about recent sales in the area if you would like more information. Obviously, as each buyer is different, and each property is different so often value is more determined by what the property is worth to a specific buyer.

Recent Sales

Prepared on: 9 March 2023

RayWhite.

155 Victory Road, Laingholm, Auckland

3 ⇌ 3 ⇌ 2 ⊜



Last Sold Capital Value Land Value Improvements \$485,000 Land Use

\$1,000,000 - 08 Feb 23 \$1,075,000 - 01 Jun 21 \$590,000 - 01 Jun 21 Residence

1.841 m² Land Area Floor Area 110 m² Roof Steel/G-Iron Walls Wood (incl Weatherboard)

Building Age 1990-1999

117 Victory Road, Laingholm, Auckland

5 등 4 → 4 ⊜



Last Sold Capital Value Land Value Improvements \$720.000 Land Use

\$1,330,000 - 22 Feb 23 \$1,350,000 - 01 Jun 21 \$630,000 - 01 Jun 21 Residence

3,474 m² Land Area 278 m² Floor Area Roof Steel/G-Iron Walls

Wood (incl Weatherboard)

Building Age 1980-1989

209 Victory Road, Laingholm, Auckland

2 등 2 →



Last Sold Land Value Improvements \$275,000 Land Use

\$830,000 - 16 Jan 23 Capital Value \$1,075,000 - 01 Jun 21 \$800,000 - 01 Jun 21 Home and Income

Land Area 2,529 m² Floor Area $71 \, m^2$ Roof Steel/G-Iron Walls

Wood (incl Weatherboard)

Building Age 1940-1949

23 Western Road, Laingholm, Auckland

3 ⇌ 2 → 3 ⊜



Last Sold Capital Value Land Value Improvements \$550,000 Land Use

\$985,000 - 18 Nov 22 \$970,000 - 01 Jun 21 \$420,000 - 01 Jun 21 Residence

1,298 m² Land Area $110 \, \text{m}^2$ Floor Area Roof Steel/G-Iron Walls Aluminum **Building Age** 1970-1979

360 Huia Road, Titirangi, Auckland

3 年 1 → 3 角



Last Sold Capital Value Land Value Improvements \$735,000 Land Use

\$904,000 - 20 Dec 22 \$1,075,000 - 01 Jun 21 \$340,000 - 01 Jun 21 Residence

Land Area 1,115 m² Floor Area 105 m² Roof Tile Profile

Walls Wood (incl Weatherboard)

Building Age 1920-1929

26 Sylvan Valley Avenue, Titirangi, Auckland

4 ⇌ 1 → 6 ⊜



Last Sold \$900,000 - 19 Dec 22 Capital Value \$1,100,000 - 01 Jun 21 Land Value \$450,000 - 01 Jun 21 Improvements \$650,000 Land Use Residence Land Area 850 m²

210 m² Floor Area Roof Walls

Steel/G-Iron Wood (incl Weatherboard) **Building Age** Prior to 1920 - exact age

unknown

Residential Insights

RayWhite.

Prepared on: 9 March 2023

Suburb: Laingholm

Number of Sales



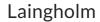
	Last 3 Months	Last 6 Months	Last 12 Months
Number of Sales	4	10	30
Percentage of Laingholm's Properties Sold	0.5%	1.25%	3.76%

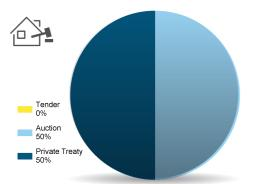
Sale Performance



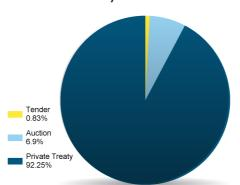
	January 2023	January 2022	% Change		Feb 2023
Median Days To Sell	Insufficient Data	Insufficient Data	Insufficient Data	Average Valuation	\$
Median Sale Price	Insufficient Data	Insufficient Data	Insufficient Data	Median List Price	NA

Sale Types in January 2023

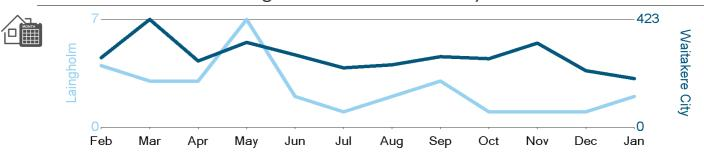




Auckland City



Number of Sales/Month in Laingholm and Waitakere City



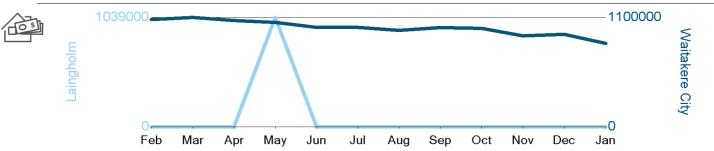
 $Sources: REINZ, Headway \, Systems \, Ltd., Custom \, Software \, Ltd.$

Residential Insights

RayWhite.

Prepared on: 9 March 2023

Median Sale Price in Laingholm and Waitakere City



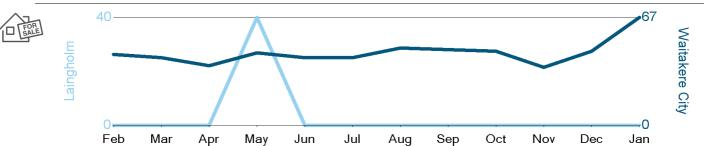
Sources: REINZ, Headway Systems Ltd., Custom Software Ltd.

Number of Listings/Month in Laingholm and Waitakere City



Sources: REINZ, Headway Systems Ltd., Custom Software Ltd., Realestate.co.nz

Median Days to Sell in Laingholm and Waitakere City



Sources: REINZ, Headway Systems Ltd., Custom Software Ltd.

Residential Insights

Prepared on: 9 March 2023



Census Data for Laingholm

Age Broad Levels



Age	Laingholm
0-14	24%
15-29	14%
30-49	32%
50-64	21%
65+	9%

Family Type



Family Type	Laingholm
Couple (no kids)	23%
Couple (with kids)	65%
Solo parent	12%

Ownership



Ownership	Laingholm
Own or Partly Own	73%
Held in a Family Trust	11%
Do not own and do not hold in a family trust	17%
Not elsewhere included*	0%

Number of Bedrooms



Bedrooms	Laingholm
One bedroom	4%
Two bedrooms	17%
Three bedrooms	43%
Four bedrooms	28%
Five or more bedrooms	9%
Total dwellings stated	846
Not elsewhere included*	0%

Data captured from New Zealand's 2018 Census of Population and Dwellings.

^{*} Not elsewhere included is used in some outputs for a combination of residuals, such as not stated, response outside scope, response unidentifiable, refused to answer, and don't know.