#### What is 91 Victory Road, Laingholm Worth to You?

Our Property Owner:

The Owners are genuinely motivated to sell their property and move on to the next stage in their property journey. Your feedback in what YOU would pay for their property is valuable as it will help them to determine what their property is worth. A property is worth what someone will pay for it.

Determining Value:

Deciding what you would pay to make this home yours is largely subjective and doesn't lead to a right or wrong answer. It is determined by a number of factors and will change for each person viewing it. Things such as finance, first impressions, value for money, personal circumstances, other properties you have seen, lost out on or made offers on will all help you to determine the price you would be willing to pay to own this home.

### YOUR HOMEWORK - HOW TO USE THIS GUIDE:

We have selected the following properties because they have characteristics that match the property being sold (please note the date of the sale). This could be location, style, floor area, number of bedrooms, views, age, land size. We would expect this property to be somewhere within the vicinity of the sales range these properties offer. Look at each of the photos and google the properties we have suggested and compare them with the property we are selling. This will help you decide whether **YOU SEE** value below, above or at that level. The market will always dictate the final price, but we trust this document helps you to work out whether your budget will fit?

We are very happy to keep in touch with you once a property has sold with the sale price or to chat to you about recent sales in the area if you would like more information. Obviously, as each buyer is different, and each property is different so often value is more determined by what the property is worth to a specific buyer.

# **Recent Sales**

Subject property: 91 Victory Road, Laingholm, Auckland Prepared on: 20 June 2023

	\$410,000 to \$1,510,000					For the property at the median, the
C.V	\$1,075,000 to \$1,575,000	Median	\$1,350,000	Mean	\$1,335,000	sale price was 2.6% below CV.

### 3 Laingholm Drive, Laingholm, Auckland



\$1,220,000 - 26 Apr 23 Last Sold \$1,125,000 - 01 Jun 21 Capital Value Land Value \$590,000 - 01 Jun 21 Improvements \$535,000 Land Use Residence

Land Area Floor Area Roof Walls Building Age

5 등 4 군 1 음

1.250 m<sup>2</sup> 150 m<sup>2</sup> Steel/G-Iron Fibre Cement Mixed/Remod

### 366B Huia Road, Titirangi, Auckland

Last Sold	\$1,450,000 - 26 Apr 23	Land Area	5,161 m²
Capital Value	\$1,575,000 - 01 Jun 21	Floor Area	200 m²
Land Value	\$780,000 - 01 Jun 21	Roof	Tile Profile
Improvements	\$795,000	Walls	Brick
Land Use	Residence	Building Age	1990-1999

### 41 Western Road, Laingholm, Auckland



\$1,265,000 - 02 May 23 Last Sold Capital Value \$1.075.000 - 01 Jun 21 Land Value \$430,000 - 01 Jun 21 Improvements \$645,000 Land Use Residence

Land Area Floor Area Roof Walls Building Age

1.576 m<sup>2</sup> 150 m<sup>2</sup> Steel/G-Iron Wood (incl Weatherboard) 1970-1979

### 117 Victory Road, Laingholm, Auckland



Last Sold	\$1,330,000 - 22 Feb 23
Capital Value	\$1,350,000 - 01 Jun 21
Land Value	\$630,000 - 01 Jun 21
Improvements	\$720,000
Land Use	Residential

Land Area Floor Area Roof Walls Building Age

3,474 m<sup>2</sup> 278 m<sup>2</sup> Steel/G-Iron Wood (incl Weatherboard) 1980-1989

#### 5 등 4 순 4 🖨

5 등 2 군 6 음

4 🛱 2 🚽

Austar Realty Ltd. Licensed Real Estate Agent REAA 2008



# **Recent Sales**

**Subject property:** 91 Victory Road, Laingholm, Auckland **Prepared on:** 20 June 2023

#### 227 Huia Road, Titirangi, Auckland



 Last Sold
 \$1,510,000 - 16 Mar 23

 Capital Value
 \$1,550,000 - 01 Jun 21

 Land Value
 \$810,000 - 01 Jun 21

 Improvements
 \$740,000

 Land Use
 Residential

Land Area4,447 m²Floor Area265 m²RoofTile ProfileWallsBrickBuilding Age2010-2019

RayWhite.

4 등 3 🚽 3 🖨

# **Residential Insights**

RayWhite.

Subject property: 91 Victory Road, Laingholm, Auckland Prepared on: 20 June 2023

# Suburb: Laingholm

## Number of Sales

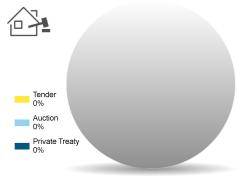
1		Last 3 Months	Last 6 Months	Last 12 Months
2	Number of Sales	4	9	19
	Percentage of Laingholm's Properties Sold	0.5%	1.13%	2.38%

### Sale Performance

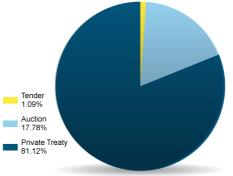
	May 2023	May 2022	% Change			May 2023
Median Days To Sell	Insufficient Data	40	▼	100%	Average Valuation	\$
Median Sale Price	Insufficient Data	\$1,039,000	▼	100%	Median List Price	NA
						MzYvNTA0

# Sale Types in May 2023

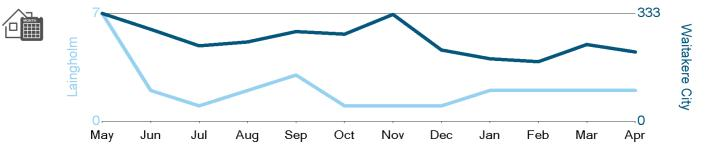
Laingholm



# Auckland City



## Number of Sales/Month in Laingholm and Waitakere City



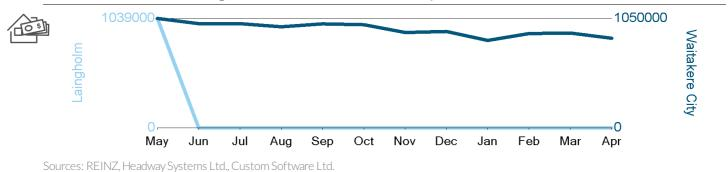
Sources: REINZ, Headway Systems Ltd., Custom Software Ltd.

# **Residential Insights**

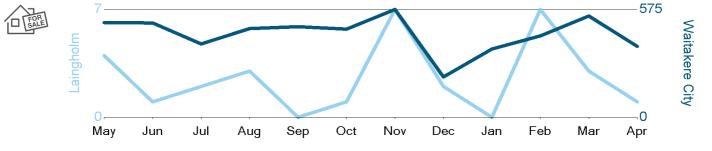
RayWhite.

**Subject property:** 91 Victory Road, Laingholm, Auckland **Prepared on:** 20 June 2023

### Median Sale Price in Laingholm and Waitakere City

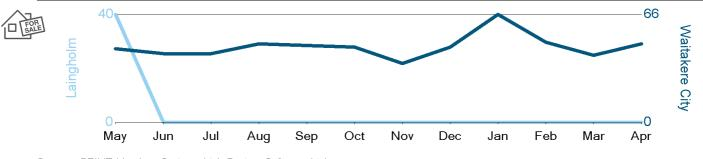


### Number of Listings/Month in Laingholm and Waitakere City



Sources: REINZ, Headway Systems Ltd., Custom Software Ltd., Realestate.co.nz

## Median Days to Sell in Laingholm and Waitakere City



Sources: REINZ, Headway Systems Ltd., Custom Software Ltd.

# **Residential Insights**

Subject property: 91 Victory Road, Laingholm, Auckland Prepared on: 20 June 2023

## Census Data for Laingholm

### Age Broad Levels

and s	Age	Laingholm
	0-14	24%
	15-29	14%
	30-49	32%
	50-64	21%
	65+	9%

## Family Type

Â	Family Type	Laingholm
	Couple (no kids)	23%
	Couple (with kids)	65%
	Solo parent	12%

**RayWhite** 

### Ownership

ίΩ`

ĺ

$\hat{\mathbf{N}}$	Ownership	Laingholm
	Own or Partly Own	73%
	Held in a Family Trust	11%
	Do not own and do not hold in a family trust	17%
	Not elsewhere included*	0%

### Number of Bedrooms

2	Bedrooms	Laingholm
Ĵ	One bedroom	4%
	Two bedrooms	17%
	Three bedrooms	43%
	Four bedrooms	28%
	Five or more bedrooms	9%
	Total dwellings stated	846
	Not elsewhere included*	0%

\* Not elsewhere included is used in some outputs for a combination of residuals, such as not stated, response outside scope, response unidentifiable, refused to answer, and don't know.

Data captured from New Zealand's 2018 Census of Population and Dwellings.