## Relab°

## 279 Huia Road, Titirangi (Auckland)

(Residential-Large Lot Zone)

# PROPERTY SUMMARY REPORT

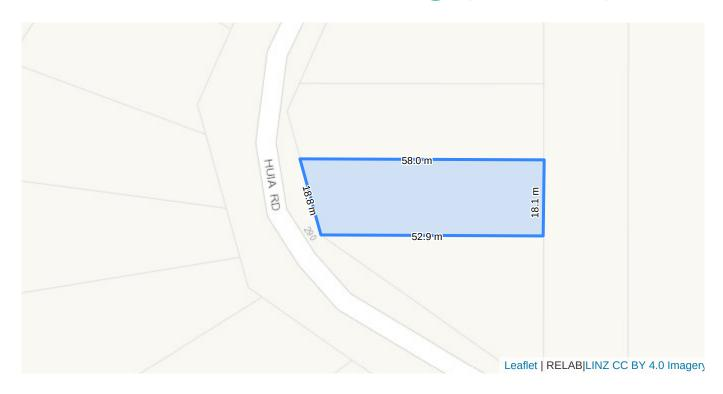
7<sup>th</sup> October 2024



#### **Table of contents**

Title Records	2
Consent Approvals	3
Subdivision Details	3
Flooding and Underground Services Map	4
Overlay, Control & Designations	5
Property Summary	6
Intermediate & College School Zones	7
Primary School Zones	8
Disclaimer	9

# 279 Huia Road, Titirangi (Auckland)



Title Records	
Ownership	<ul> <li>Melina Rangiaho</li> <li>David Tavita Lemalie</li> <li>(Owner since 12 Aug 2016)</li> </ul>
Land Title	Freehold 1007 m <sup>2</sup> (Title issued from 26 Apr 1948)
Certificate of Title	NA900/118
Legal Description	Fee Simple, 1/1, Lot 69 Deposited Plan 31765, 1,007 m2
Zoning	Residential-Large Lot Zone

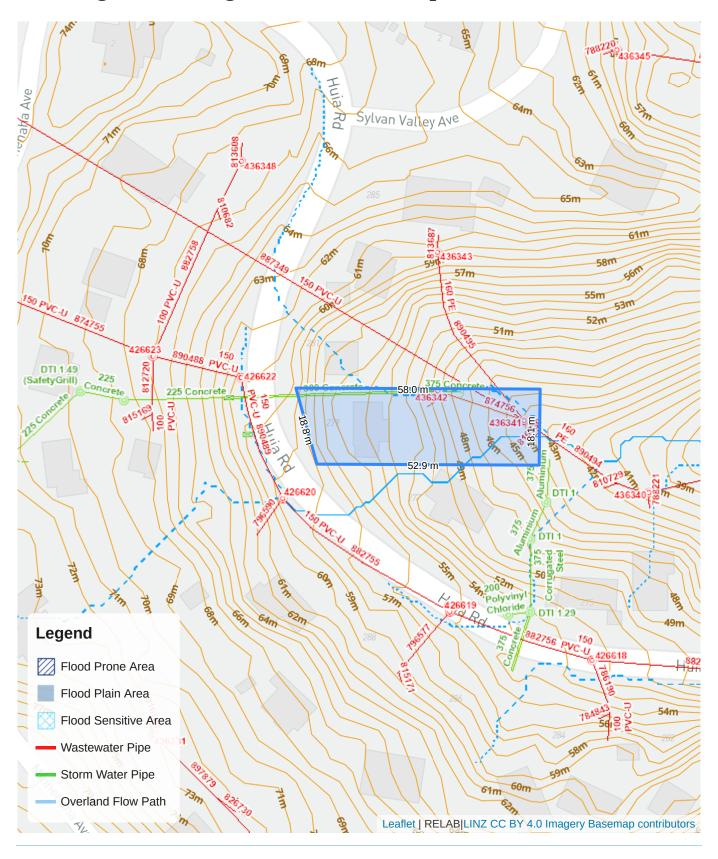
## **Consent Approvals**

17 Feb 2020	RES1: Installation of Kent Logfire II insert solid wood burner. (4 years ago)
-------------	---

#### **Subdivision Details**

• This property is not subdividable.

#### Flooding and Underground Services Map





#### **Overlay, Control & designations**

#### **Controls**

- Macroinvertebrate Community Index Native
- Stormwater Management Area Control TITIRANGI / LAINGHOLM 1 Flow 1
- Macroinvertebrate Community Index Urban

#### **Overlays**

- Significant Ecological Areas Overlay Terrestrial
- Waitakere Ranges Heritage Area Overlay Extent of Overlay
- Waitakere Ranges Heritage Area Overlay Subdivision Schedule

#### **Property Summary**



Floor area

Bedroom(s)



Bathroom(s)

144 m<sup>2</sup>

5

2 (Estimated)



Year built (approximate)



Cladding



Roof

No Record



XXX0s



Plastic Parking



Pool



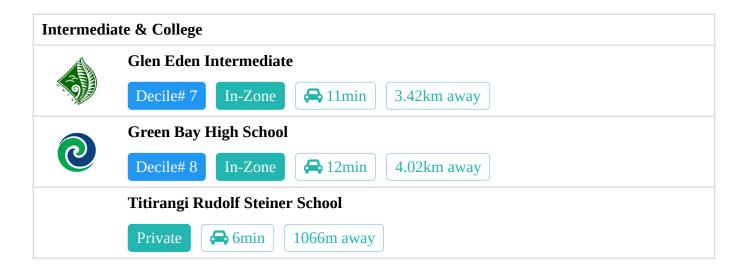
Natural/Urban View

Property View

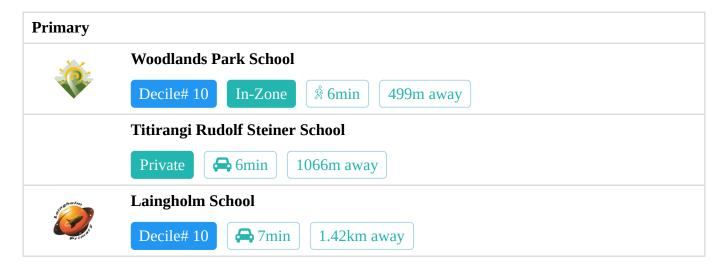
**Single (Freestanding)** 

**Swimming Pool** 

#### **School Zoning**



### **School Zoning**



#### Disclaimer

This document is intended to provide general information about considerations that may affect future development and resource consent applications at the subject site. The information is indicative only and subject to change over time. Resource consent considerations also depend on the activities being proposed. As such, this report alone should not be relied upon for evaluating future development potential or resource consent considerations. Property Portal Limited (Relab) accepts no liability or responsibility to any person for any loss in connection with this report, including any error in, or omission from, any information made available through this report.

Full Terms of Use can be found on our website at <a href="https://relab.co.nz/terms">https://relab.co.nz/terms</a>.